Adding Value to Satellite Images using Machine Learning and Image Processing Techniques

José Manuel Fonseca

Nova University of Lisbon School of Sciences and Technology

SPACOMM 2020 The Twelfth International Conference on Advances in Satellite and Space Communications February 23, 2020 to February 27, 2020 - Lisbon, Portugal Co-authors: André Damas Mora Leonardo Martins Carlos Garcia João Pires

© ESA/Illustration: Pierre Carril

The NOVA University

















Instituto de Tecnologia Química e Biologica António Xavier

- Faculty of Sciences and Technology
- Faculty of Social and Human Sciences
- School of Business and Economics
- Medical School
- Faculty of Law
- Information Management School
- Institute of Tropical Medicine
- Institute of Chemistry and Biology António Xavier
- Public Health School



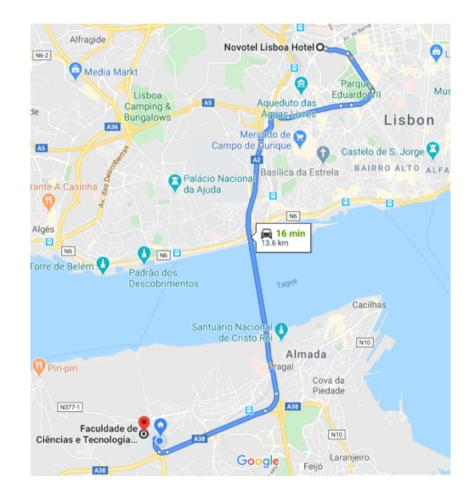
The Faculty of Sciences and Technology of NOVA Lisbon

- Monte da Caparica, Portugal (15Km from Lisbon downtown)
- > 30 ha Campus
- 8500 students 1100 new students every year
- 1500 MSc and PhD students
- 16 research centers
- 540 professors 170 staff members
- 14 Departments and 8 support services





Campus location (south side of the Tagus river)





The "25 de Abril" bridge

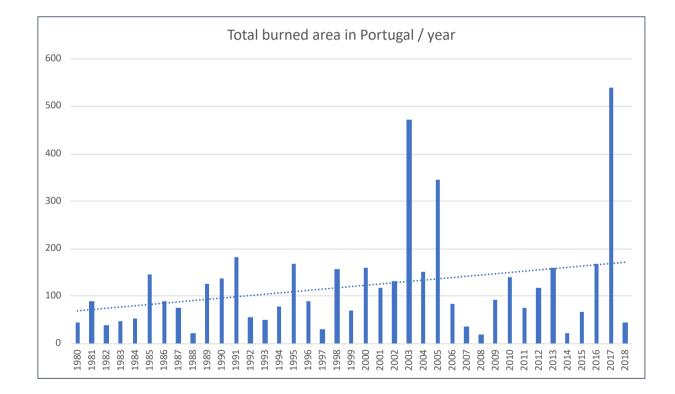
The Campus of FCT-NOVA

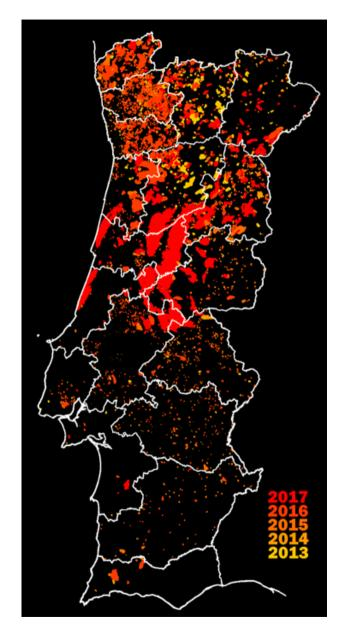


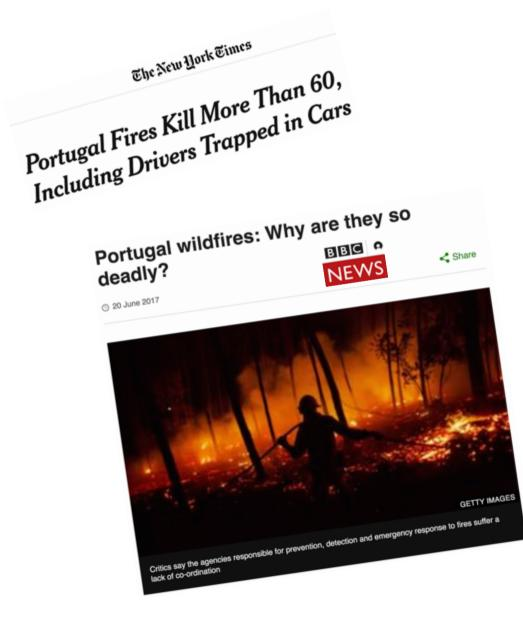
Fires in Portugal

6

Burned area in Portugal



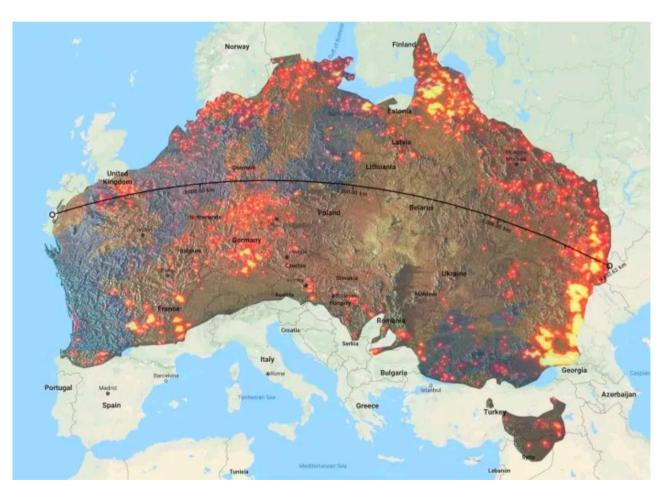






17th June 2017 - 66 deads 15th October 2017 - 45 deads

Australia 2019/2020



The Shocking Size of the Australian Wildfires





Sources: CalFire/Russian Federal Forestry Agency via BBC, New York Times

∈ () ⊙

- statista 🗹
- 186,000 square kilometres burnt
- Over 5,900 buildings destroyed
- At least 34 people killed

Satellite image processing

The Copernicus constellation


- Copernicus Sentinel-1
 - Sentinel-1A and Sentinel-1B were launched on 3 April 2014 and on 25 April 2016
 - All-weather, day and night radar imagery for land and ocean services
- Copernicus Sentinel-2 revisit time of 5 days free access
 - Sentinel-2A and Sentinel-2B were launched on 22 June 2015 and on 7 March 2017
 - High-resolution optical imagery for land services
 - Examples: vegetation, soil and water cover, inland waterways and coastal areas.
 - Sentinel 2C and 2D are planned to launch in 2020 and 2021 (cut revisit time)
- Copernicus Sentinel-3
 - Sentinel-3A and Sentinel-3B were launched on 16 February 2016 and on 25 April 2018
 - High-accuracy optical, radar and altimetry data for marine and land services.
 - Examples: sea-surface topography, sea- and land-surface temperature, ocean colour and land colour with high-end accuracy and reliability.
 - **<u>EUMETSAT</u>** operates the marine mission while <u>ESA</u> delivers the land mission.
- Copernicus Sentinel 5p air pollution monitorization
- Sentinel 4 and 6 still to be launched







IPSentinel- Portuguese infrastructure for storing and providing images of Sentinel satellites



Register

Access

Sentinel Satellites Imagery - Portugal

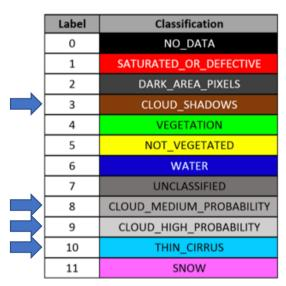
https://ipsentinel.pt/

Sentinel-2 bands

Band	Resolution	Central Wavelength	Description
B1	60 m	443 nm	Ultra blue (Coastal and Aerosol)
B2	10 m	490 nm	Blue
B3	10 m	560 nm	Green
B4	10 m	665 nm	Red
B5	20 m	705 nm	Visible and Near Infrared (VNIR)
B6	20 m	740 nm	Visible and Near Infrared (VNIR)
B7	20 m	783 nm	Visible and Near Infrared (VNIR)
B8	10 m	842 nm	Visible and Near Infrared (VNIR)
B8a	20 m	865 nm	Visible and Near Infrared (VNIR)
B9	60 m	940 nm	Short Wave Infrared (SWIR)
B10	60 m	1375 nm	Short Wave Infrared (SWIR)
B11	20 m	1610 nm	Short Wave Infrared (SWIR)
B12	20 m	2190 nm	Short Wave Infrared (SWIR)

Cloud detection – sentinel scl mask

- Sentinel-2 provides Level-2 products: scene classification mask
- Level 2A-processing is split into two parts:
 - Scene Classification (SC) pixel classification map
 - Cloud
 - Cloud shadows
 - Vegetation
 - Soils/deserts
 - Water
 - Snow
 - Atmospheric Correction (S2AC) aims at transforming TOA (top of atmosphere) to BOA(bottom of atmosphere) reflectance.
- For our work, values 3, 8, 9 e 10 were considered "clouds"




Scene classification values

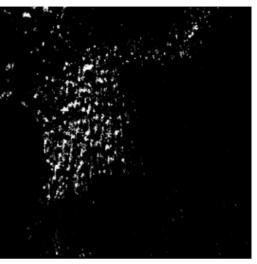


Clouds High Probability (9)

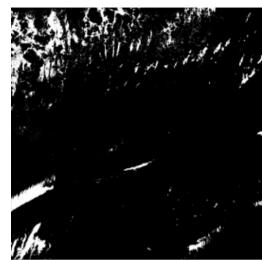


Clouds Medium Probability (8)





Cloud Shadows (3)




Cloud Thin Cirrus (10)

Resulting Cloud

Mask Image

16th December 2019 15

RGB Image




Water detection

Automatic detection and evaluation of water bodies



Does Sentinel-2 indentify water (code 6)?



Sentinel-2 water detection

Our water detection

Sentinel-2 bands and indexes used for water classification

	Band	Resolution	Central Wavelength	Description
	B1	60 m	443 nm	Ultra blue (Coastal and Aerosol)
	B2	10 m	490 nm	Blue
	B3	10 m	560 nm	Green
Dr	B4	10 m	665 nm	Red
	B5	20 m	705 nm	Visible and Near Infrared (VNIR)
	B6	20 m	740 nm	Visible and Near Infrared (VNIR)
	B7	20 m	783 nm	Visible and Near Infrared (VNIR)
	B8	10 m	842 nm	Visible and Near Infrared (VNIR)
Not used	B8a	20 m	865 nm	Visible and Near Infrared (VNIR)
	B9	60 m	940 nm	Short Wave Infrared (SWIR)
Not used	B10	60 m	1375 nm	Short Wave Infrared (SWIR)
	B11	20 m	1610 nm	Short Wave Infrared (SWIR)
	B12	20 m	2190 nm	Short Wave Infrared (SWIR)

Calculated indexes:

Normalized Difference Vegetation Index – **NDVI** = (B8 – B4) / (B8 + B4) Normalized Difference Water Index – **NDWI** = (B8 – B12) / (B8 + 12) Modified Normalized Difference Water Index – **MNDWI1** = (B3-B11) / (B3+B11) Modified Normalized Difference Water Index – **MNDWI2** = (B3-B12) / (B3+B12)


Water classifier

- Inputs:
 - Sentinel-2 bands: 1,2,3,4,5,6,7,8,9,11,12
 - Ndvi
 - Ndwi
 - Mndwi1
 - Mndwi2
- CART Decision Tree (Matlab)
- Trainning set: 15 000 000 pixels from 12 months 1 250 000 pixels from each month
- The Ground Truth: the COS Land-Cover Land-Use maps

Water detection

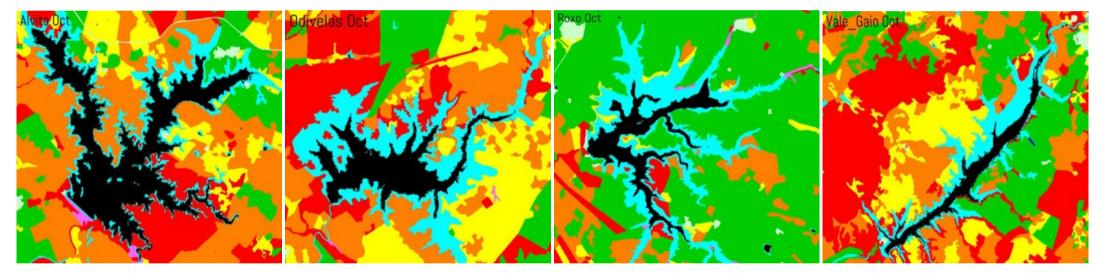
The Ground Truth

- COS Land using occupation map periodically updated by DGT – Direção Geral do Território (3 years cycle)
- Portuguese COS has 10 mega-classes:
 - 0 Ocean
 - 1 Artificialized territories
 - 2 Agriculture
 - 3 Grassland
 - 4 Agroforestry areas
 - 5 Forests
 - 6 Bushland
 - 7 Open spaces or little vegetation
 - 8 Wetlands
 - 9 Water Bodies



Classes 0, 8 and 9 are considered water

The ground truth problem



Alvito dam - October 2019

Odivelas dam - October 2019

Roxo dam - October 2019

Vale Gaio dam - October 2019

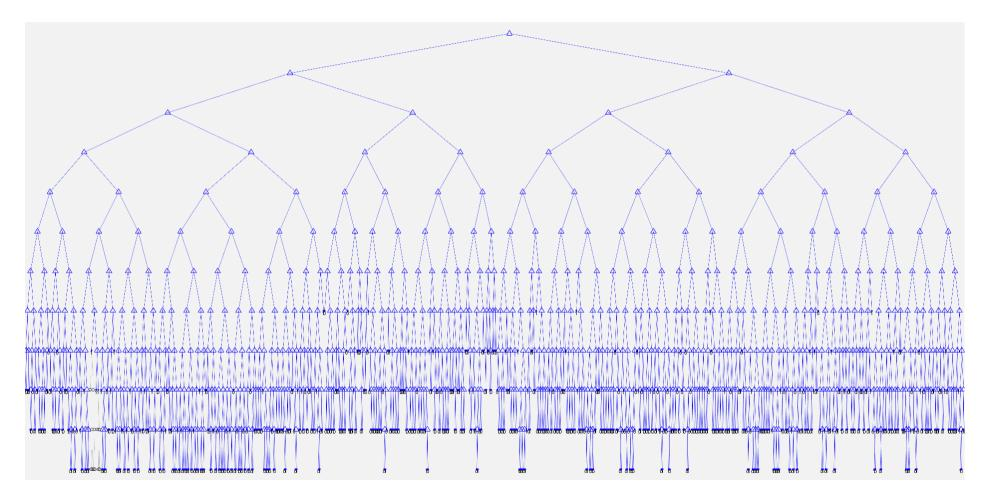


Water bodies according to COS




Real water bodies

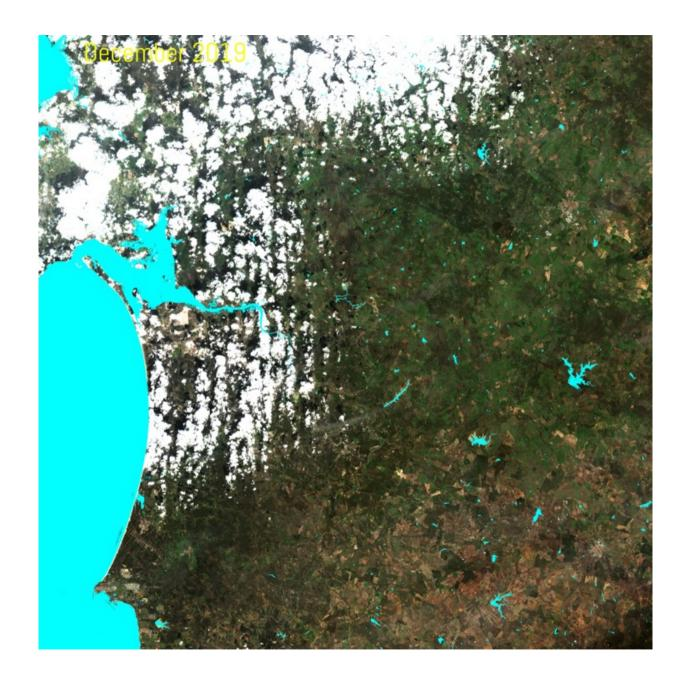
A complex decision tree... that works



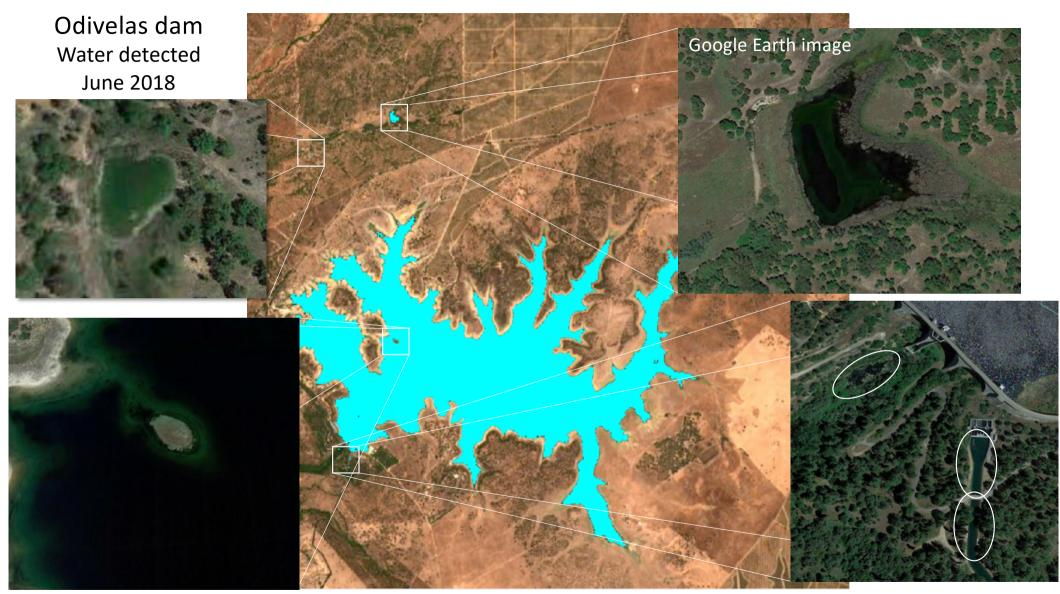
How shall we train the classifier?

							Train						\square
	Jan	Feb	Mar	Apr	May	Jun	Jul	Aug	Sep	Oct	Nov	Dec	Global
Jan	98,96	94,12	86,63	74,22	47,88	98,05	85,32	83,86	48,47	98,76	98,62	98,83	98,89
Feb	90,0	98,97	98,71	96,05	96,42	98,46	97,51	94,16	98,17	98,69	98,87	98,77	98,91
Mar	93,79	93,74	99,06	93,42	94,15	94,1	93,33	92,67	93,52	93,36	93,99	94,03	99,05
Apr	98,91	98,89	98,00	99,15	99,88	99,04	98,98	98,57	98,69	98,78	99,04	98,95	99,14
May	98,31	98,31	98,82	90,70	99,08	98,32	98,73	98,47	98,56	98,46	98,76	98,53	99,04
Jun	95,97	97,67	90,43	96,02	85,20	98,79	80,77	95,06	25,2	97,92	98,4	98,23	98,67
Jul	98,55	98,44	98,68	98,95	98,93	90,36	99,01	98,07	98,87	98,61	98,84	98,78	98,98
Aug	98,67	98,54	98,63	98,9	98,8	98,87	90,26	98,88	98,86	98,65	98,79	98,74	98,92
Sep	98,57	98,71	98,05	98,81	98,84	98,79	98,81	91,20	98,83	98,56	98,74	98,61	98,89
Oct	98,31	75,85	66,15	85,64	82,09	97,74	89,11	82,48	30,00	98,82	98,27	98,5	98,72
Nov	98,57	89,19	71,27	79,93	67,45	97,59	91,91	85,17	46,18	90,51	98,77	98,52	98,81
Dec	98,74	91,85	79,69	69,54	57,44	98,34	90,43	84,95	46,68	98,68	90,54	98,9	98,81





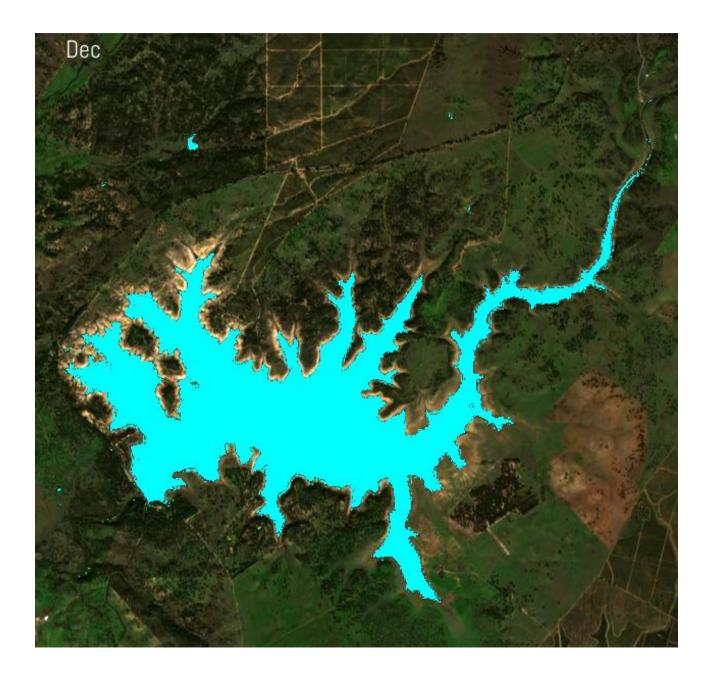
Water detection during 2019



Alvito Dam example

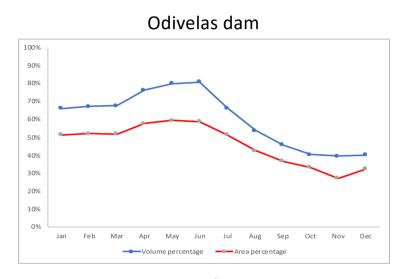
Is water always water?



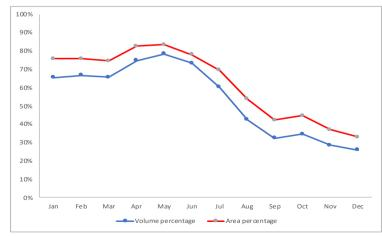


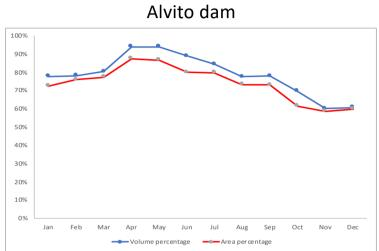
Odivelas dam during 2019

Estimated area vs Measured volume (2019)

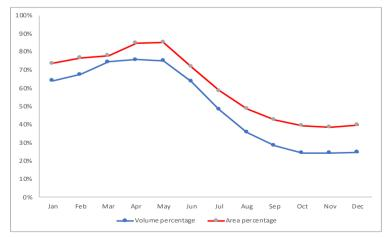




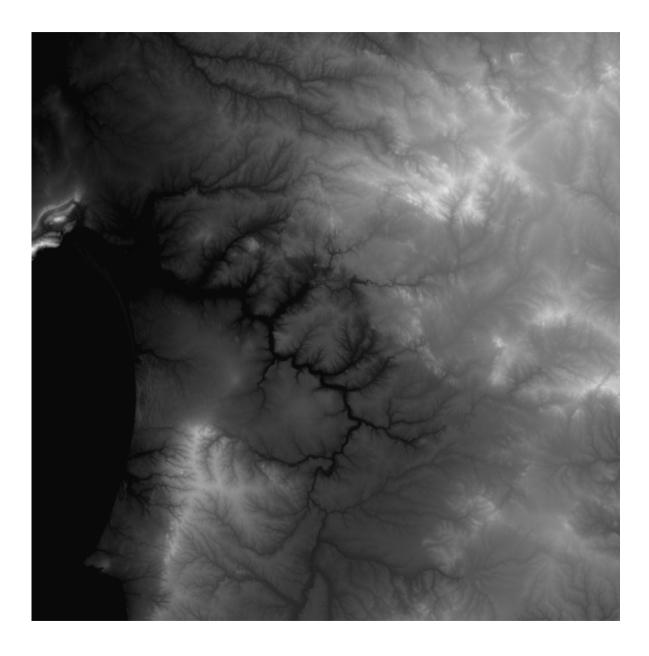




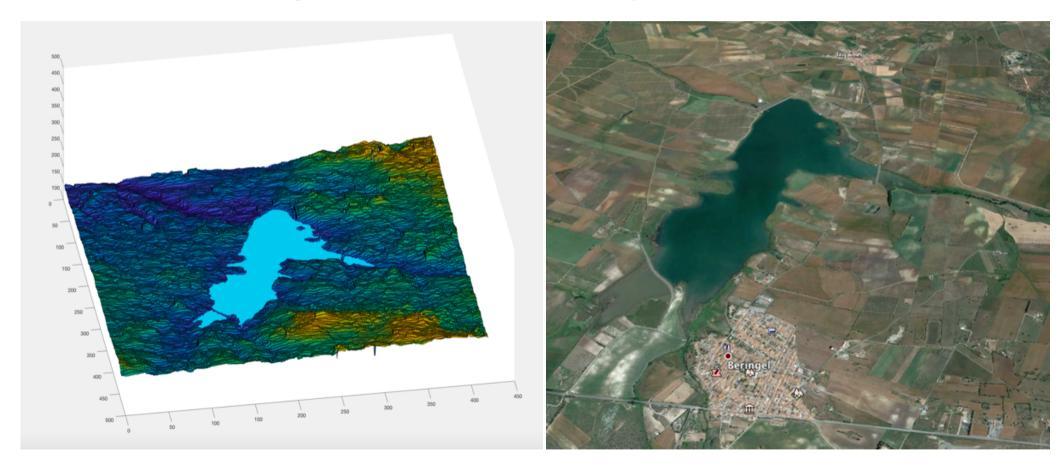
Vale Gaio dam




Digital Elevation Model by EarthData¹



Water volume estimation based on Digital Elevation Model by EarthData¹



¹https://earthdata.nasa.gov/



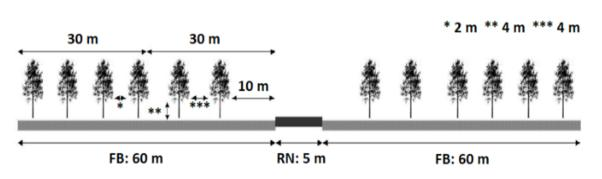
Fire breaks Semi-automatic Fire Break Maintenance

Semi-automatic Fire **Operations Detection**




Fire Break Maintenance Operations Detection

- The Portuguese Institute of Nature and Forest Conservation defined the Fire Breaks Network (11 125Km, 1 600Km already implemented)
- A Fire Break is a strip of land that has been strategically and artificially modified, where vegetation density is reduced to break up the continuity of fuel






- It acts as a barrier to slow or stop the progress of wildfire
- Its maintenance must be ensured and verified periodically



Example of a maintenance operation



Band 04 image of intervention on a FB in Serra dos Candeeiros

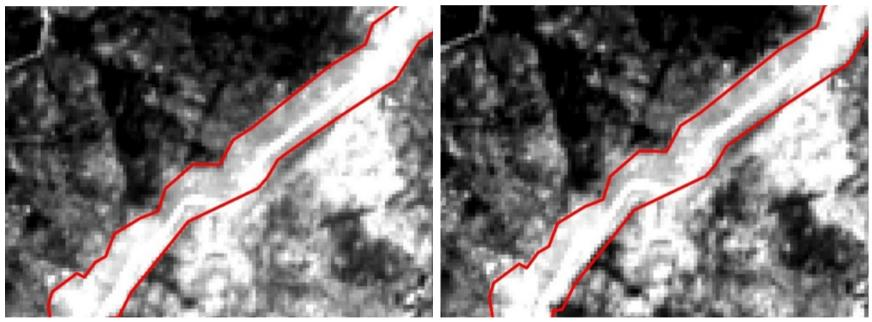


8 May 2017

4 July 2017

Fire break detection problems

- Geolocation error: translactional offset < 1.5 pixels
- Fire breaks between 60m and 125m are 6 to 12 pixels wide



Original Image

Corrected image Estimated offset of 0.7 North/South and -0.11 East/West

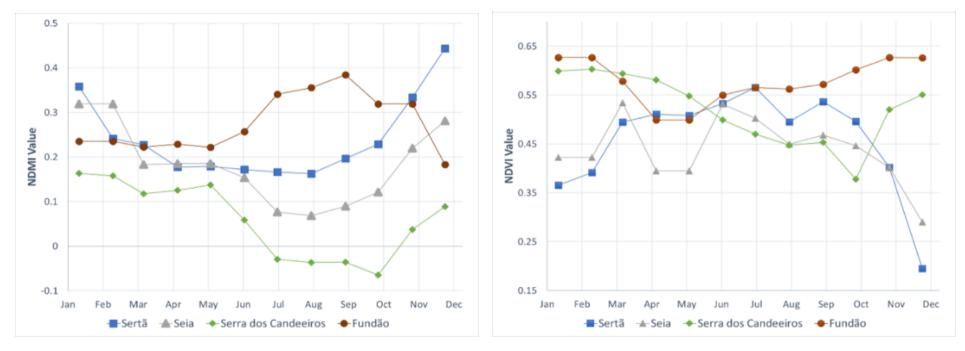
Bands and indices

Sentinel-2 bands: B02, B03, B04, B05, B07, B08, B8A, B11 and B12

Index	Description	Equation
NDMI	Normalized Difference Moist Index	$\frac{B08-B11}{B08+B11}$
NDVI	Normalized Difference Vegetation Index	$\frac{B08-B04}{B08+B04}$
RVI	Ratio Vegetation Index	<u>B04</u> B08
NMDI	Normalized Multi-band Drought Index	$\frac{B8A - (B11 - B12)}{B8A + (B11 - B12)}$
NDI	Normalized Difference Index	$128 \times \left(\frac{B03 - B04}{B03 + B04} + 1\right)$
ExG	Excess of Green	$2 \times B03 - B04 - B02$
ExR	Excess of Red	$1.3 \times B04 - B03$
ExGR	Excess of Green minus Excess of Red	ExG - ExR
MExG	Modified Excess	$0.441 \times B04 - 0.811 \times B03 + 0.383 \times B02 + 18.78745$

Calculated indices

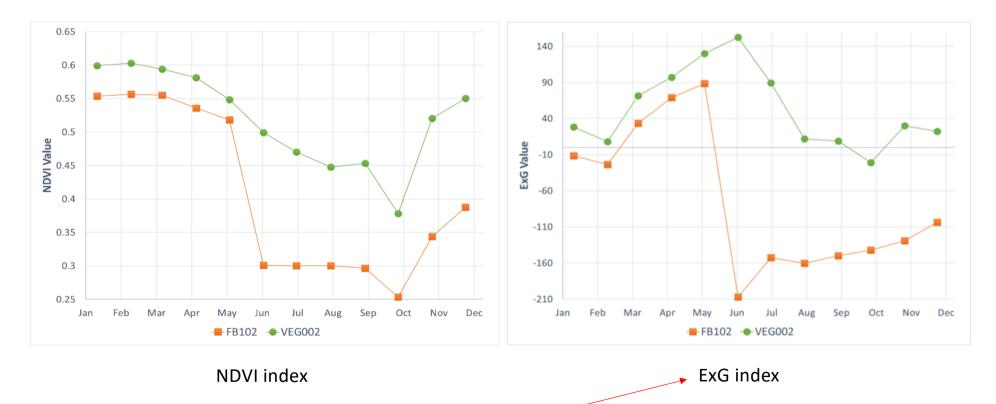
Vegetation index along the year



NDMI index

NDVI index

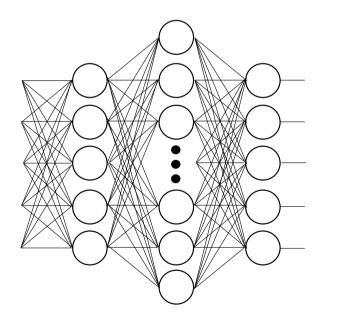
Comparison FB and VEG



ExG index is adequated for operation detection

Fire Break detection

- A Neural Network with one hidden layer varying the number of neurons in the interval [5,100] with steps of 5 was adopted
- Features were grouped for evaluation

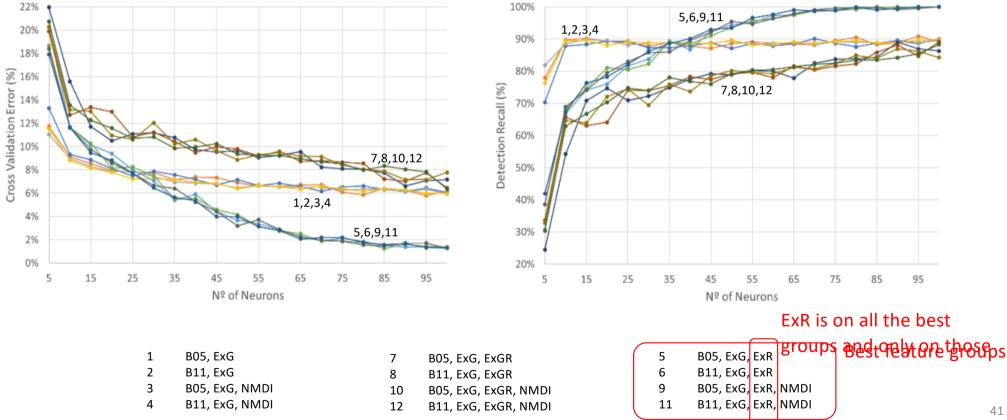


Group	Features
1	B05, ExG
2	B11, ExG
3	B05, ExG, NMDI
4	B11, ExG, NMDI
5	B05, ExG, ExR
6	B11, ExG, ExR
7	B05, ExG, ExGR
8	B11, ExG, ExGR
9	B05, ExG, ExR, NMDI
10	B05, ExG, ExGR, NMDI
11	B11, ExG, ExR, NMDI
12	B11, ExG, ExGR, NMDI

SelectKBest feature selection algorithm

Is network size important?

A neural network with 53 neurons on the hidden layer was choosen to classify based on Group 5



41

Classification results on maintenance operations

	Classification results for the training dataset.				
-	Median Filter Data		Mean Filter Data		
Detection	Yes	No	Yes	No	
Recall (%)	93	98	97	99	
Precision (%)	94	98	89	97	
F1-Score (%)	93	98	93	98	
Relative Error (%)		3.1	3	.3	

False positives must be avoided (few positive examples available)

Classification results for the validation dataset (average of all generated classifiers).


		Median Filter Data		Mean Filter Data		
Detection		Yes	No	Yes	No	
	Recall (%)	87	97	77	98	
]	Precision (%)	57	99	64	99	
	F1-Score (%)	68	98	70	99	
Re	lative Error (%)	2.9		2.5		

Conclusions

- Land-Cover Land-Use maps
 - Water detection and evaluation is accurate
 - Production of automatic simplified Land-Cover Land-Use maps is possible but very difficult (preliminary tests indicate errors in the order of 30% to 40% of the pixels)
 - Improve the classification by more adequate trainning set selection
- Fire Break Maintenance Operations Detection
 - The developed methodology produces acceptable results
 - Mean filtering is more conservative but median filter facilitates maintenance detection (but with tendency for more false positives)

Acknowledgments

- Our partners:
 - DGT Direção Geral do Território
 - IMS Information Management School
 - ICNF Instituto da Conservação da Natureza e das Florestas
 - ISA Instituto Superior de Agronomia



- This work was partially supported by grants:
 - IPSTERS DSAIPA/AI/0100/2018 Sistema de reconhecimento terrestre do IPSentinel,
 - FORESTER PCIF/SSI/0102/2017 Rede de sensores combinada com modelação da propagação do fogo integrado num sistema de apoio à decisão para o combate a incêndios florestais
 - FUELMON PTDC/CCI-COM/30344/2017 Monitorização Remota de Corta-Fogos para Proteção de Fogos Florestai

Adding Value to Satellite Images using Machine Learning and Image Processing Techniques

Thank you for your attention

Questions?

José Manuel Fonseca

Nova University of Lisbon School of Sciences and Technology

SPACOMM 2020 The Twelfth International Conference on Advances in Satellite and Space Communications February 23, 2020 to February 27, 2020 - Lisbon, Portugal

S ESA/Illustration: Pierre Carril