Research Directions in Sensor Networks

Kendall E. Nygard North Dakota State University

IARIA InfoSys Conference Sint Maarten March 27, 2012

Project sponsor acknowledgements: U.S. Department of Energy, Army Research Office, Office of Naval Research, Air Force Office of Scientific Research, NASA, National Science Foundation

Outline and Problem Categories

- Sensors and Sensor Networks
- Coverage and Sensor Distribution
- Hierarchies and Clustering
- Mobile Sensors
- Sensor Failures and Self-Healing
- Sensor Scheduling
- Routing
- Security and Encryption

Sensors, Sensor Nodes, Mobile Sensors

Crossbow Mica mote



Crossbow Stargate



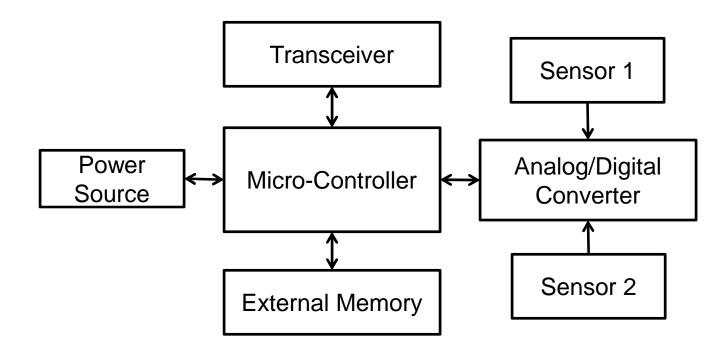


NASA – Mobile Platform



SmartPhone

Sensor Node Architecture

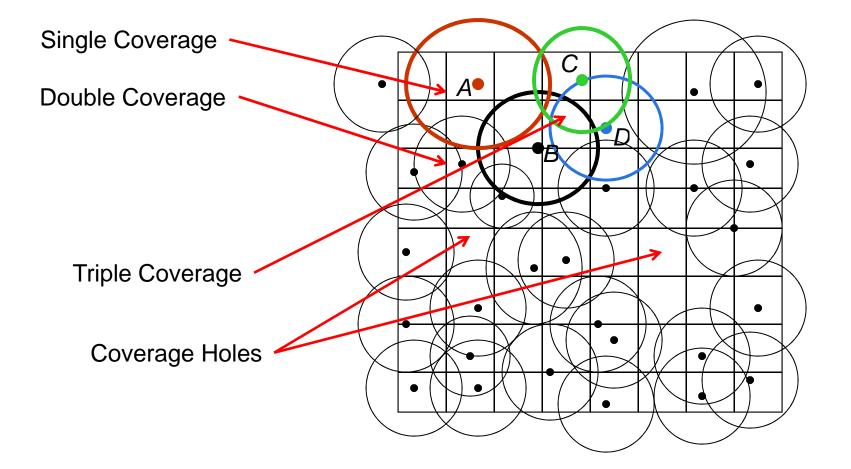


Sensor Node Characteristics

- Small
- Battery power or harvested power
- Limited power \rightarrow Limited lifetime
- Limited RF communication radius
- Environmental conditions can be harsh
- Low reliability \rightarrow node failures
- Static in many applications, but can be mobile
- Network topology is can be dynamic as nodes fail or others join
- Homogeneous or heterogeneous networks
- Unattended operation

Energy Efficient Surveillance System 1. An unmanned plane (UAV) deploys motes Zzz.. Sentry 3.Sensor network detects 2. Motes establish an sensor network vehicles and wakes up with power management the sensor nodes

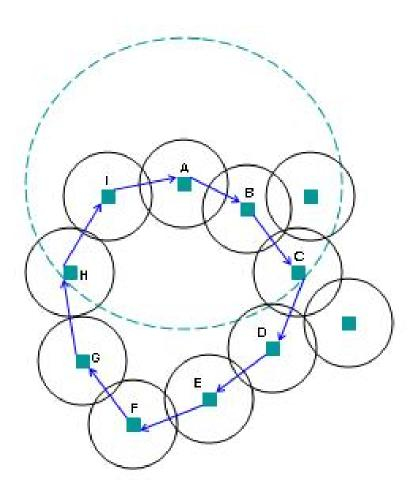
Geographical Coverage and Distribution



Research Problems in Coverage and the Distribution of Sensors

Problem	Solution Approach
Numbers of sensors to achieve a minimum coverage level	statistical analysis
Self-location	Protocols and calculations using signal strength, reference nodes,and triangulation

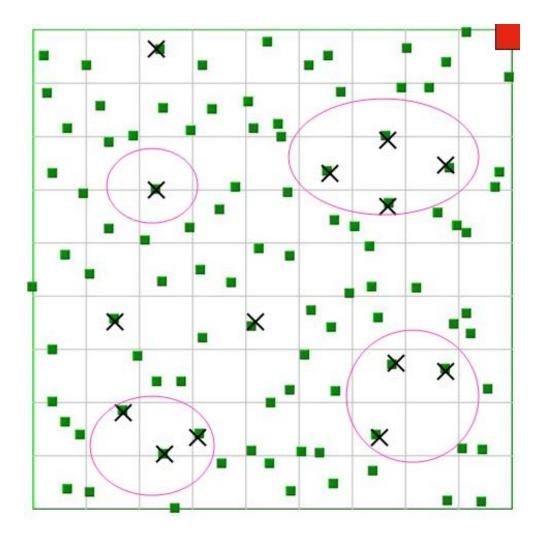
Research Problem: Coverage Hole Discovery and Boundary Calculations



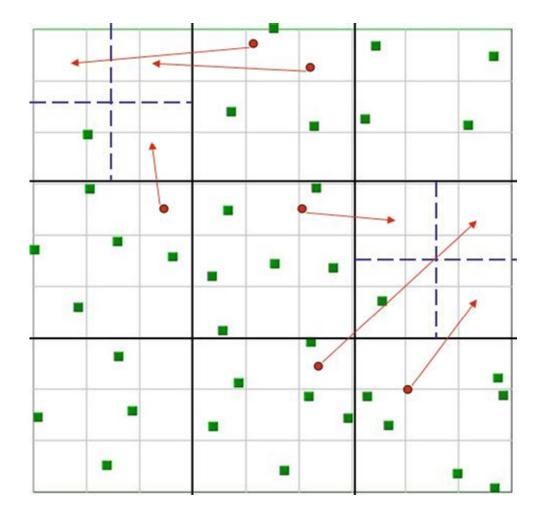
Research Problems using Mobile Sensors

Problem	Goal of Algorithmic Approaches to Direct Movements
Cover holes in sensing coverage.	Cover Holes
Improve network connectivity and topology	Reduce connectivity gaps and increase redundant communication paths
Dynamically respond to new sensing tasks	Establish or increase coverage where needed
Compensate for node failures	Cover gaps caused by the failures
Reconfigure when new nodes are added	Optimize the new topology

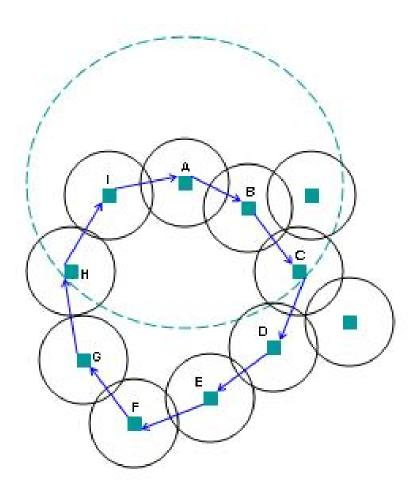
Routing Voids Caused by Sensor Failures



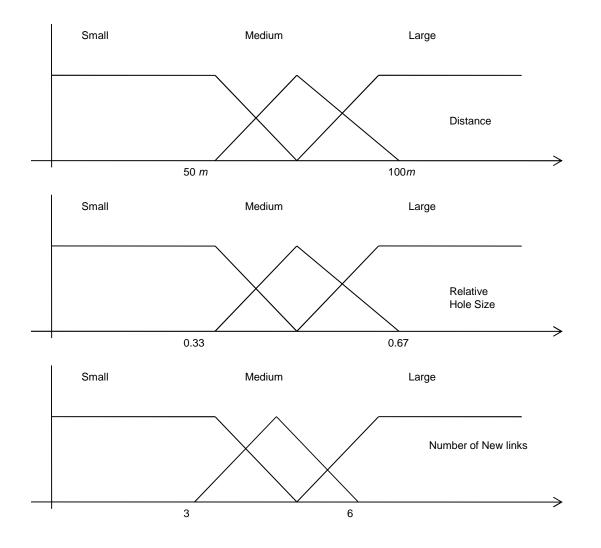
Mobile Sensors Move to Improve Coverage



Research Problem: How to Direct Mobile Sensors to Move and cover the holes?



Fuzzy Logic Functions to Drive Mobile Sensor Movement



De-Fuzzification Movement Rules

Distance	Size	Number of New Connections	Decision
L	-	-	Ν
Μ	M/S	S	Ν
Μ	M/S	L	Y-
Μ	L	L	Y
S	L	S	Y+
S	M	S	Y
S	S	S	Ν
S	L	M	Y+
S	M	M	Y+
S	S	M	Υ
S	L/M	L	Υ
S	S	L	Y-

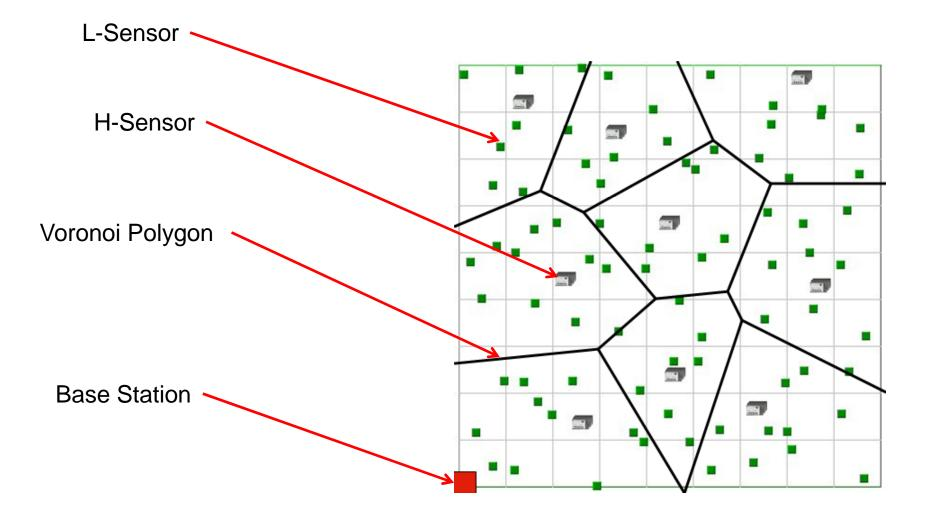
High and Low Level Sensors

- High-level sensors (like Stargate) have better capabilities than Low-level sensors (like Mica) in terms of communications, computation, memory/storage, energy supply, and reliability.
- Call them H-sensors and L-sensors respectively

Research Problems regarding Architectures with Low and High Level Sensors (Hierarchies)

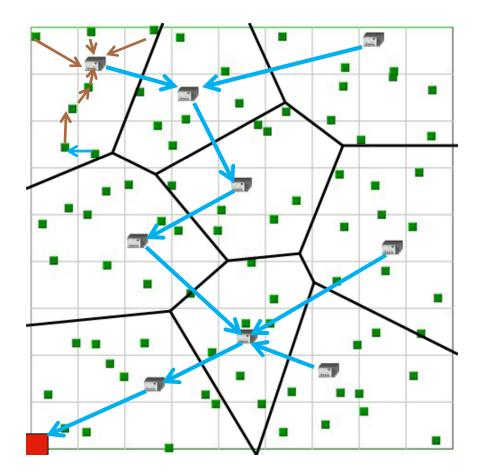
Problem	Goal of Algorithmic Approaches to Utilize the H-Sensors
Design 2-level topology to support energy-efficiency and high data rates to a base station	Cluster the L-sensors around each H- sensor which serve as relay heads, and establish intra and inter cluster routing
Manage H-sensors to support privacy, authenticity, and integrity	Establish secure routing protocols at the 2 levels
Coordinate sensing tasks over time and track mobile objects.	Build secure and efficient time synchronization schemes
Build intelligence into the sensor network	Build Neyman-Pearson and/or Bayesain Models
Build self-healing into the sensor network	Reconfigure routing tables when sensors fail

Hierarchies and Clustering



Intra and Inter Cluster Routing

- Shortest path trees intra and Inter cluster
- L-sensors can have small transmission radius
- Backbone H-sensors have longer transmission range and higher bandwidth
- H-sensors can carry out data fusion and other intelligent operations



Tabu Search to Improve Clusters

Step 1: Create Voroni clusters as an initial solution solution i. Set $i^* = i$ and k=0.

Step 2: Set k=k+1 and generate candidate neighborhood clusters by carrying out non-Tabu boundary node exchanges between clusters.

Step 3: Generate candidate neighborhood clusters by carrying out non-Tabu cyclic transfers among clusters.

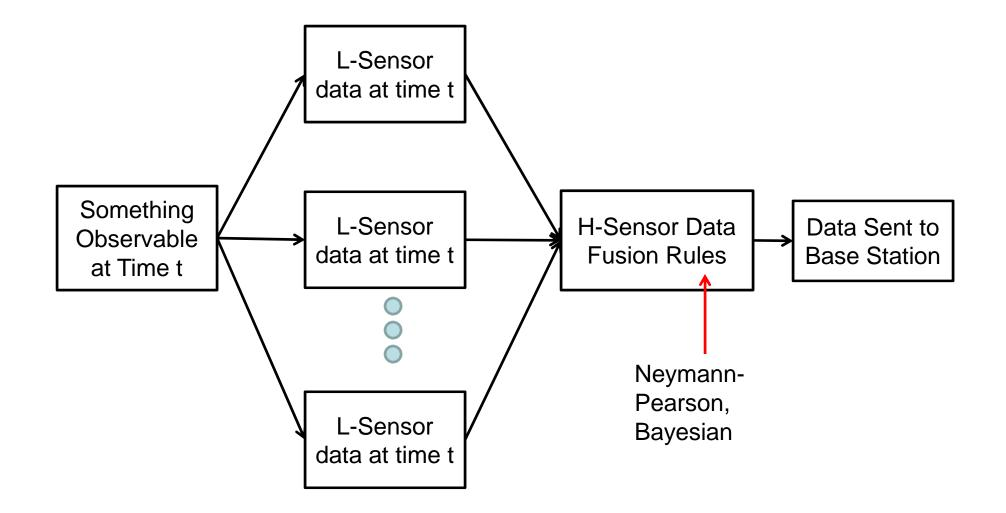
Step 4: Choose the best cluster set i from Steps 2 and 3 in terms of a routing metric (distance or hop count)

Step 5: Compare metrics. If $f(i) < f(i^*)$ then set $i^* = i$.

Step 6: Update the Tabu list.

Step 7: If a stopping condition is met then stop. Else go to Step 2.

Data Fusion at an H-Sensor Relay Node

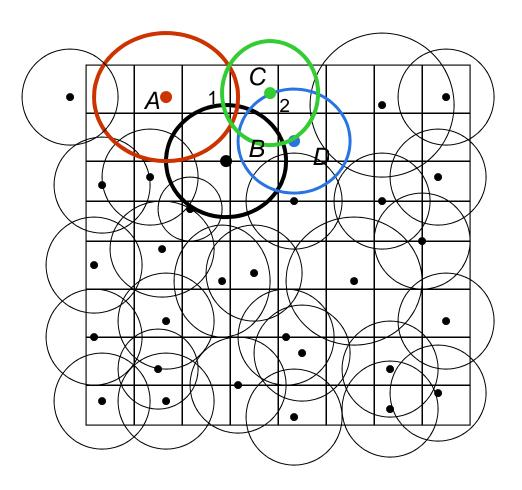


Research Problems in Scheduling Differentiated Sensors

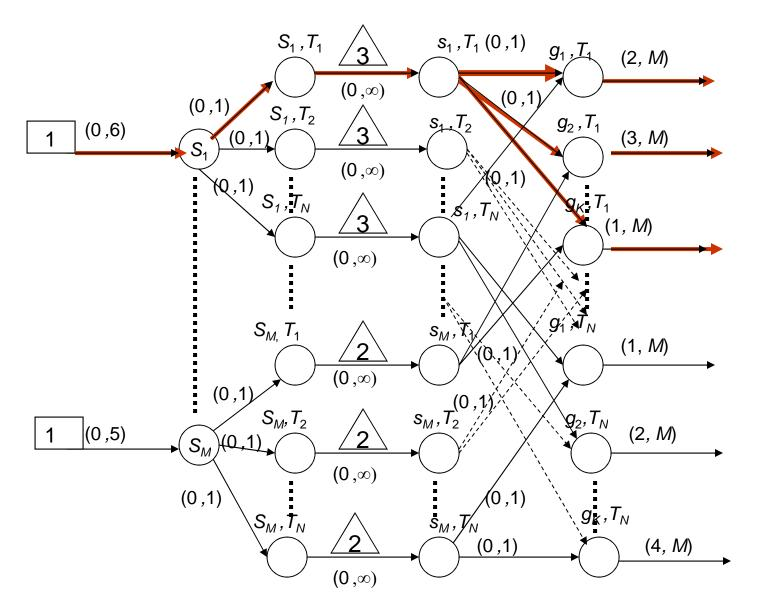
Problem	Goal of Algorithmic Approaches
Extend useful sensor lifetime	Build on/off times for all sensors while maintaining a threshold percentage of coverage
Self-heal sensor schedule when sensors fail	Rebuild on/off times for all sensors while maintaining a threshold percentage of coverage

Scheduling Problem Approach

- Superimpose a grid
- Calculate grid cells covered by each sensor
- Discretize time periods
- Configure supply/demand network



Generalized Network Flow Model For Sensor Scheduling



24

Generalized Network Flow Model

 $\begin{aligned} x_{ij} &= \text{amount of flow on arc } (i, j) \\ \mu_{ij} &= \text{multiplier of arc } (i, j) \\ b_i &= \text{demand at node i} \\ c_{ij} &= \text{cost of unit flow on arc } (i, j) \\ u_{ij} &= \text{upper bound on flow on arc } (i, j) \\ l_{ij} &= \text{lower bound on flow on arc } (i, j) \end{aligned}$

$$Min \sum_{i,j} c_{ij} x_{ij}$$

Subject to:

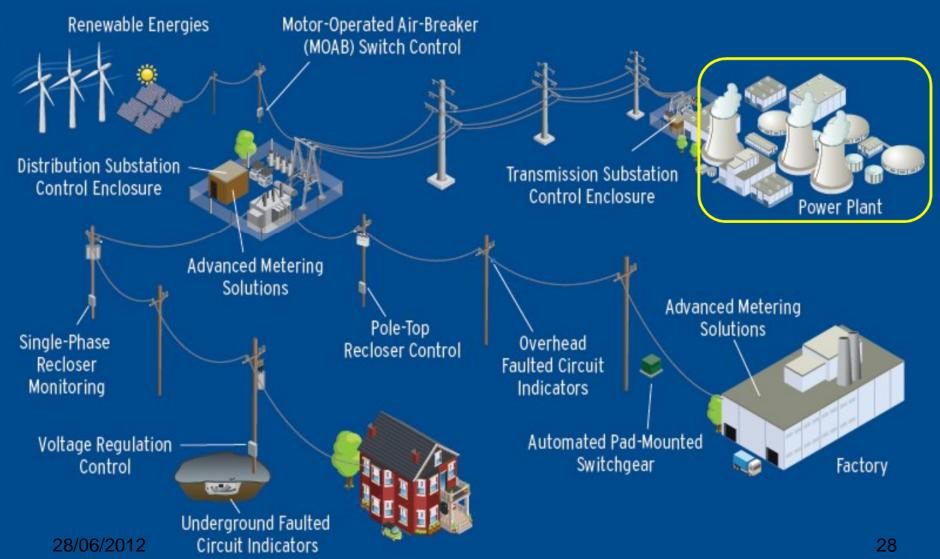
$$\sum_{i} \mu_{ij} x_{ij} - \sum_{j} x_{ji} = b_i \quad \forall node i$$
$$l_{ij} \leq x_{ij} \leq u_{ij} \quad \forall arc (i,j)$$

Security and Key Management in Heterogeneous Sensor Networks

Problem	Goal of Algorithmic Approaches
Reduce communication	Build a management framework using
overhead, computation	Rabin's cryptosystem for encryption keys
overhead, and storage	the supports confidentiality, authenticity,
requirements for security	and availability and allows H-sensors to
protocols, while supporting	establish key space information to L-
scalability.	sensors

Miscellaneous Projects

Instrumentation/Sensors in the Smart Grid



Cooperating Unmanned Air Vehicles

🍰 Orion Swarm	🧬 Microphone 📮 Tools 😰 🗧	- 🗆 🗙
Action		Help
	• •	Location Value Destroy Type (183, 102) 1 No S
	•	
		Number of UAVs: 5 Number of Waves: 1 Number of Targets: 10 Target Threshold: 11 Number of Patrol Points: 6 Search Length: 10 Mission: Track
<u>Start</u> <u>Wave</u> <u>Pause</u> <u>Stop</u>		Target Type: Single Show Coordinates: Show Patrol Track: Scenario:

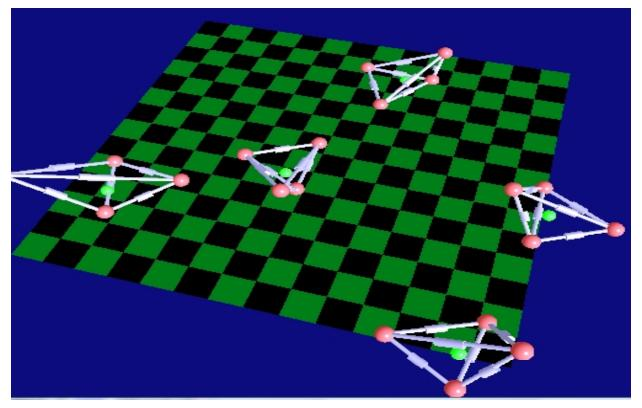
TETWALKERS

Cooperative Control

- Mission goals negotiated
- Waypoints determined
- Rough path planning
- Rough obstacle avoidance

Autonomous Control

- Path planning
- Obstacle avoidance
- Step and gait choices
- Collision avoidance





Wrap-up: Interesting Research Problems Abound in....

- Coverage and Sensor Distribution
- Hierarchies and Clustering
- Mobile Sensors
- Sensor Failures and Self-Healing
- Sensor Scheduling
- Routing
- Security and Encryption